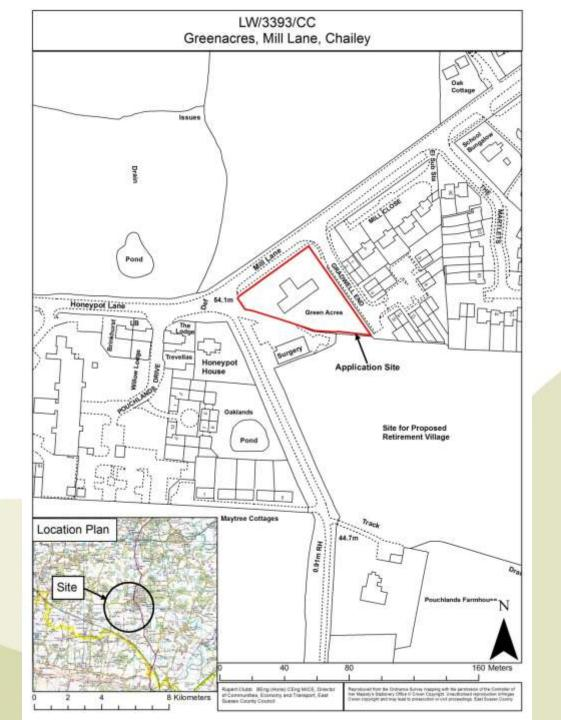
LW/3393/CC

Greenacres, Mill Lane, Chailey

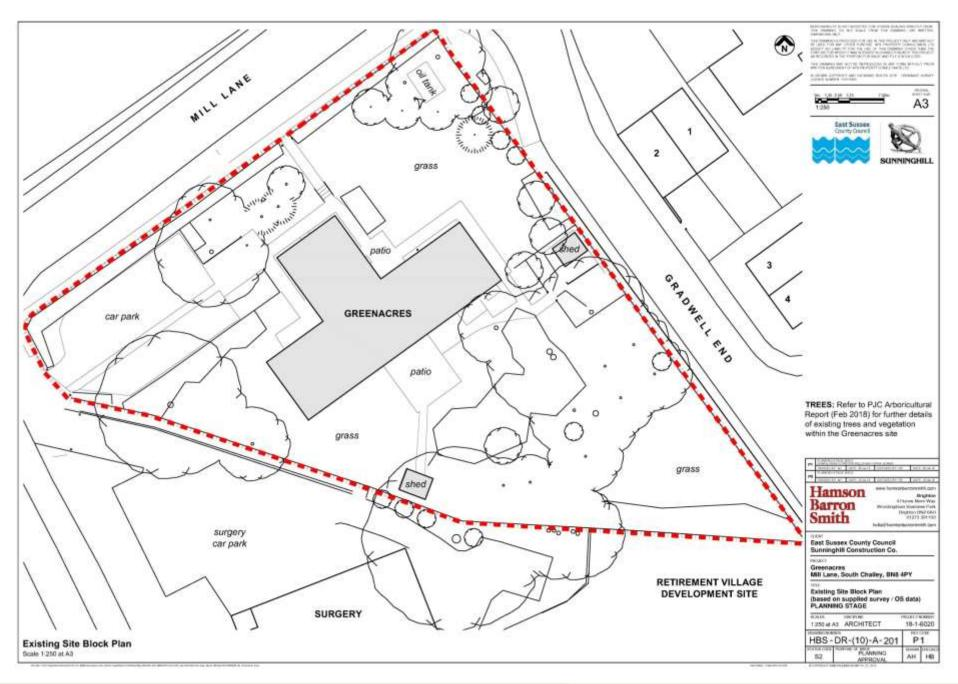


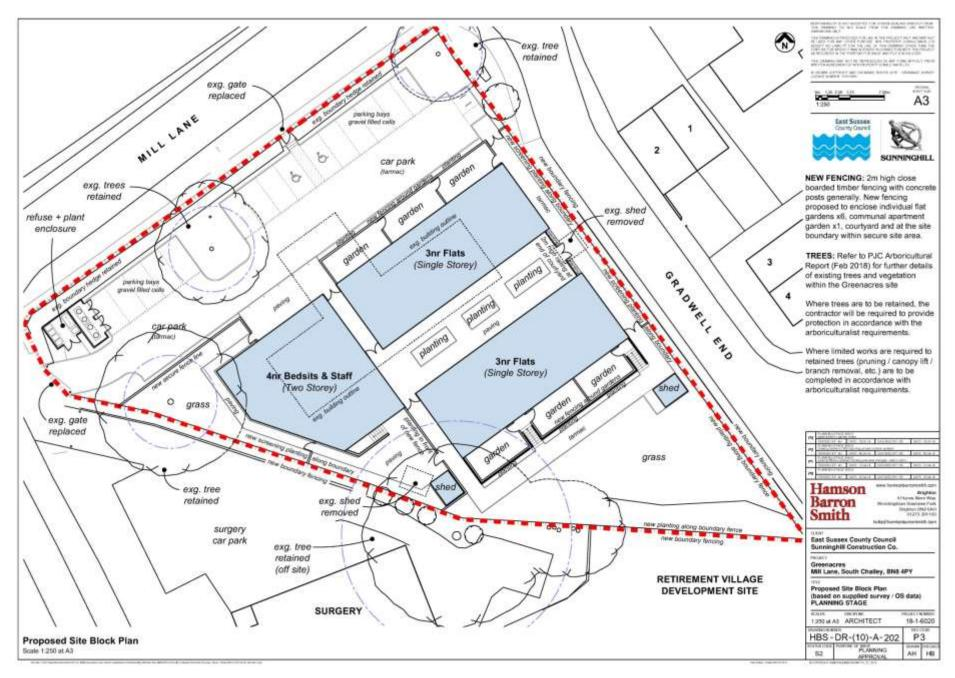




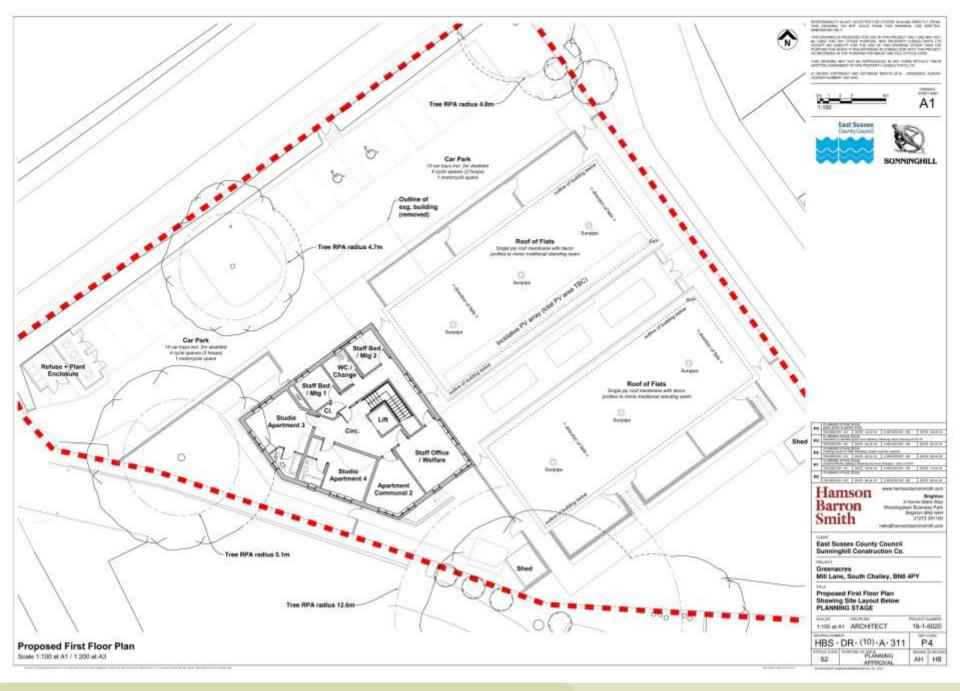


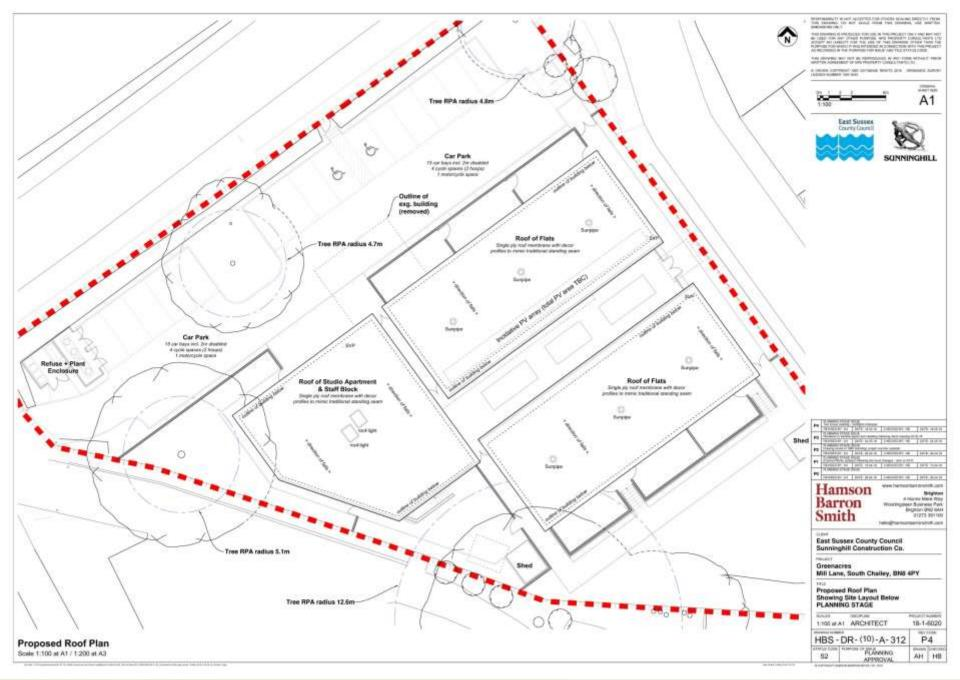


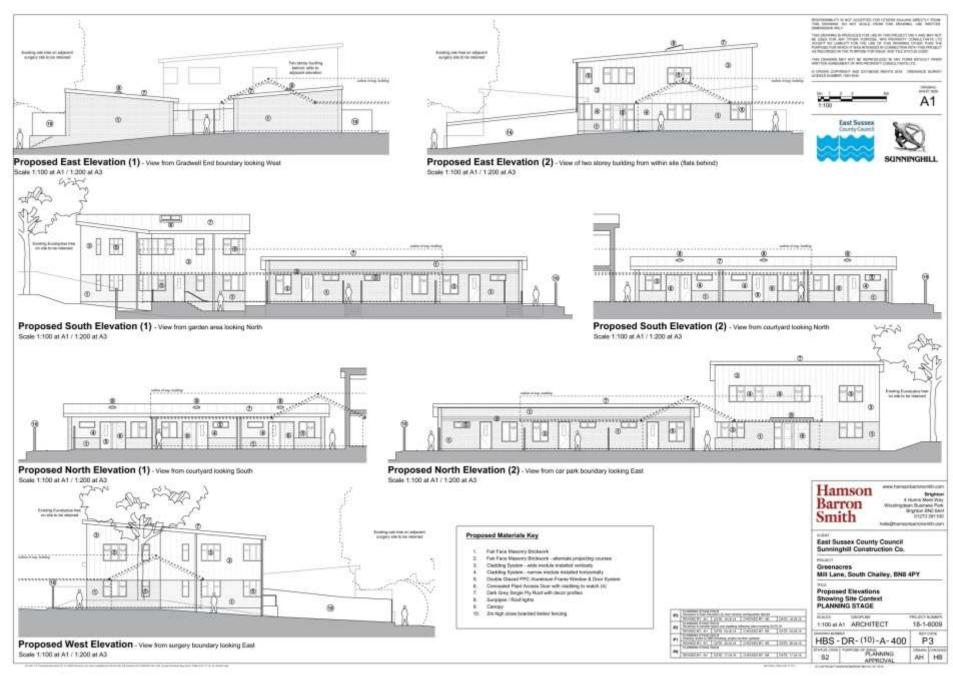


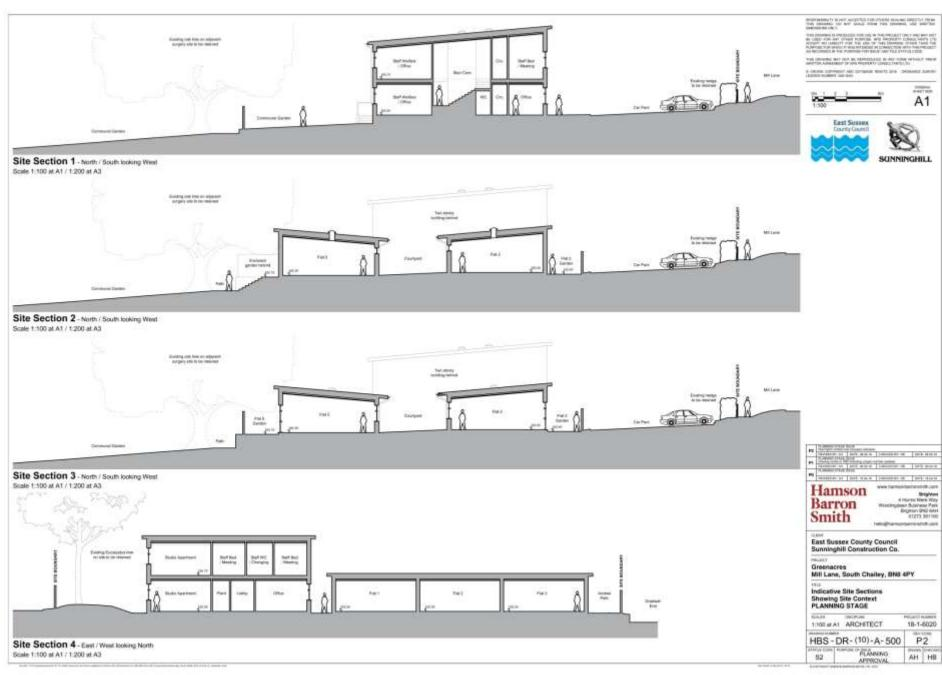
























A1



2007000

APPROVAL

18-1-6020

P2

AH HB





View westwards along Mill Lane. Junction with Gradwell End to centre right with application site behind. Numbers 1 & 2 Gradwell End to centre left and 4 Mill Close next door. The Lodge distant right



View looking northwards up Gradwell End. Boundary of application site is to the left. Numbers 3 & 4 Gradwell End in the foreground to right with numbers 1 & 2 Gradwell End in the distance.





View from Mill Lane looking south-eastwards towards junction with Gradwell End. The application site is behind the hedge to the right and the Maple and Crab Apple are to be retained as is the hedge. The roof of number 2 Gradwell End is just visible to the right of centre.



View from Mill Lane looking south-westwards. The application site is behind the hedge to the left. The first floor and roof of Honeypot House is in the centre with The Lodge to the right.





View from Mill Lane / Honeypot Lane looking south-eastwards. The application site is behind the white van The Lodge is foreground to the right with Honeypot House behind.





The shared bellmouth. Application site access is through the black gates. Surgery to the right with mature Oak in the grounds. Maple to left is to be retained as is Eucalyptus behind telegraph pole. Proposed 2 storey building is sited behind the Eucalyptus.













View from the north-east corner of the application site with boundary hedging to Mill Lane on the right. Note fall in site levels from this boundary.







LW/3393/CC

Greenacres, Mill Lane, Chailey

